

INTRODUCTION OF COMPANY

CONTENTS

O1 OVERVIEW O2 BUSINESS O3
PARTNER

Company Information



Grouwing Through Challenges

VISION

Global Marine IT Challenger **VALUE**

Innovation, Communications and Sustainable

Name of company KJ ENGINEERING CO.,LTD President & C.E.O. Ok Kyung Seok #605, EunsanBay Bldg., 88, Jungang-daero, Jung-gu,

Busan, Republic of Korea

Address

Field of business

Trade(export, import), Electronic Equipment, Radio Communication Equipment, Software Development and Supply, Publishing

Founded on

2012. 03. 20

Capital

500,000,000

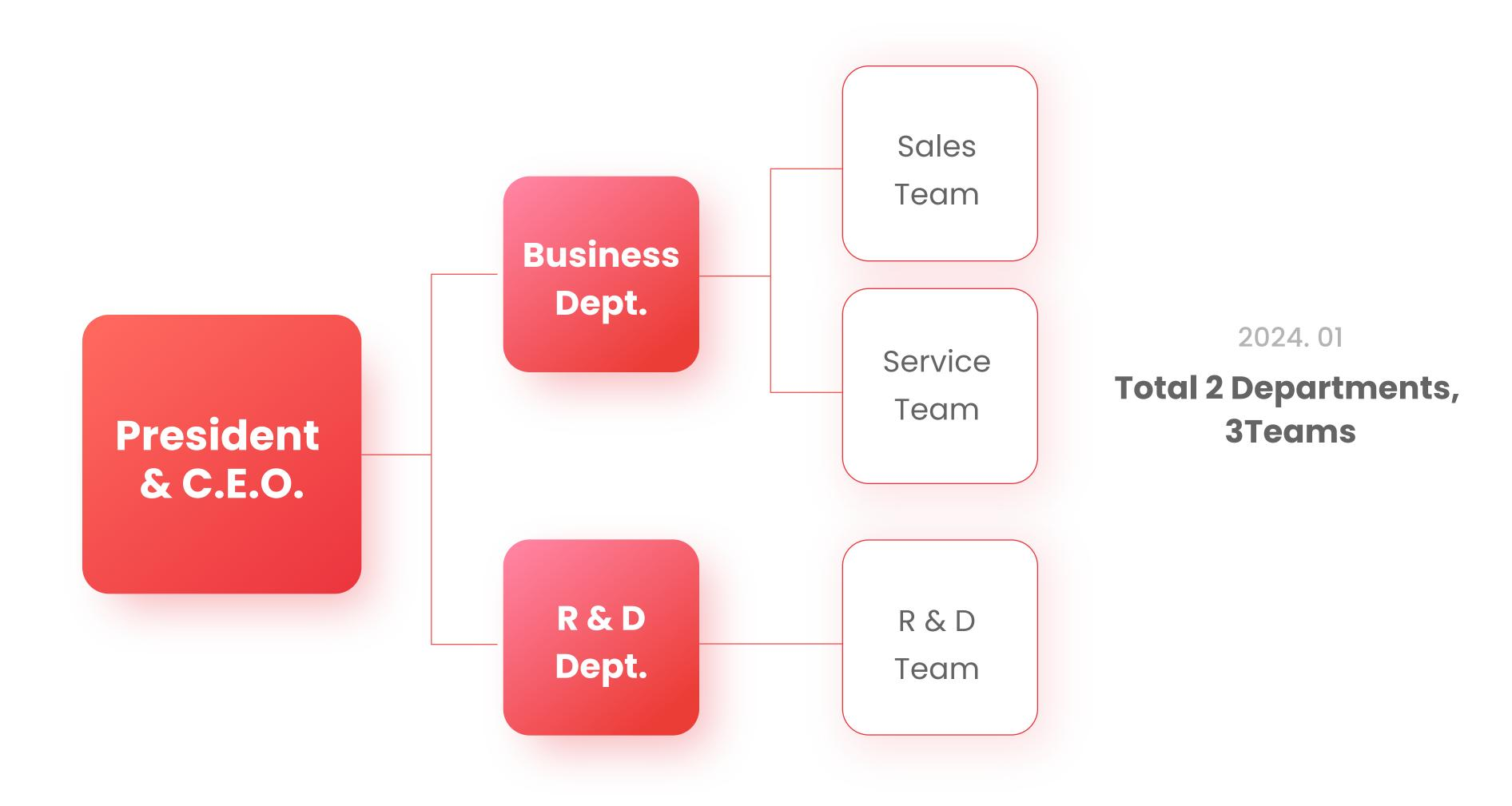
Tel. 051-404-5650



E-mail. sales@kjeng.kr 🔓 Homepage. kjeng.kr







JRC Agent & JRC ECDIS
e-Learning Training Partner
Established Enterprise Institute

° 2013

InnoBiz

National e-Navigation Biz. (2016~)

· 2016

KR Service company

The world excellence company in maritime transport & port industry

Certified by Busan City Alphatron Marine partner

Sales agent for Marine Equipment Autonomous Ship Technology

Development Project with MOF (2020~)

Certified by Class NK AlphaCaptain-PMS

KVH Partner

Marine entertainment service

· 2020

· 2022

· 2012

Found

· 2014

Venture

Otesat Maritel

Satellite Airtime Service

· 2017

Primar Partner

Global ENC Provider

· 2019

Information &

· 2018

Communication Biz.

Win the Excellence Award in Solution at e-Learning Korea Excellent Service & Product Contest · 2021

Acquired ISO 9001:2015 Certified by KR

Class NK Service company

· 2023

LR Service company
CCS Service company
BV Service company

Prospective Design-Driven Company Certified by Ministry of Trade, Industry and Energy KJENGINEERING

Overview

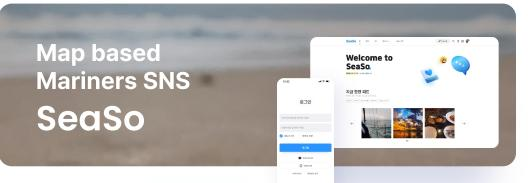
02 BUSINESS

Marine Solutions
















O JRC Sales Agent








INMARSAT

JUE-501



SMART SHIPSmart Ship Viewer (SSV)





Satellite Comm. Solution

- Fleet Xpress
- VSAT
- Iridium
- Anti-Piracy
- Maritime Telecommunications Service

O Tech. Service



Installation and Repair

- Navigation & Communication Equipments
- Safety Radio Service
- Satellite Communication
- CCTV System
- UHF Onboard Comm. System
- GPS, ANEMOMETER



SR/SE Inspection

- Classification Survey
- Korea Communications Commission
 radio station permission
- Korea Communications Agency
 radio station inspection
- VDR Annual Performance Test(COC issue)
- Newly introduced ship's T.O.C. task

02 BUSINESS

Smart Bridge Monitoring System

O Service Overview

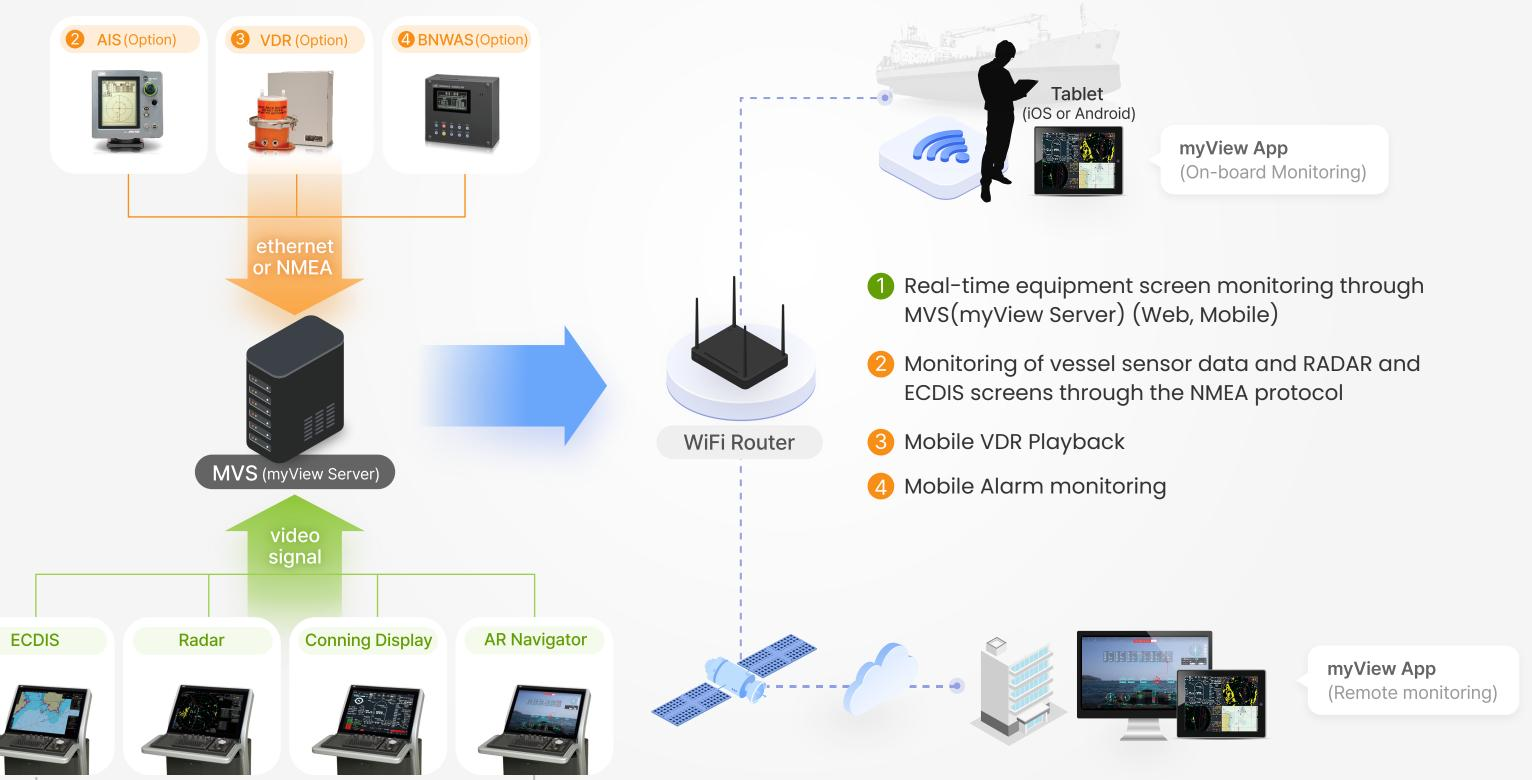
'myView' is a system that remotely monitors the status of navigation equipment on board a ship using smart devices.

Video, alarms, and sensor data received from ship equipment, VDR, and AMS are securely stored in the MVS (myView Server).

The data is then transmitted to various smart devices on board the ship through both wired and wireless networks, and can be displayed in various channels based on user-defined settings.

With 'myView,' achieve real-time monitoring of the ship's status seamlessly, whether onshore or offshore, enabling swift remote response and optimizing safety and operations for a sustainable navigation experience.





02 BUSINESS

myView

Smart Bridge Monitoring System

Main Function

Monitoring Screen





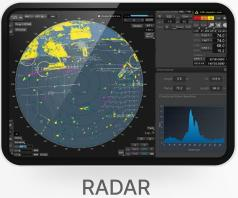


MULTI MONITORING

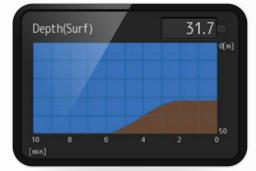
AR NAVIGATION

SENSOR GAUGES











- **CONNING DISPLAY**
- **ECHO SOUNDER**



- 02 Easy access via web or smartphone anytime, anywhere
- 03 Large capacity 720 hours of video storage on local server (VDR Playback)
- 04 Ship identifying information is protected under ISO 27017/27018
- 05 Cost saving with wireless connectivity
- 06 On·Off shore integrated monitoring through myView routing server





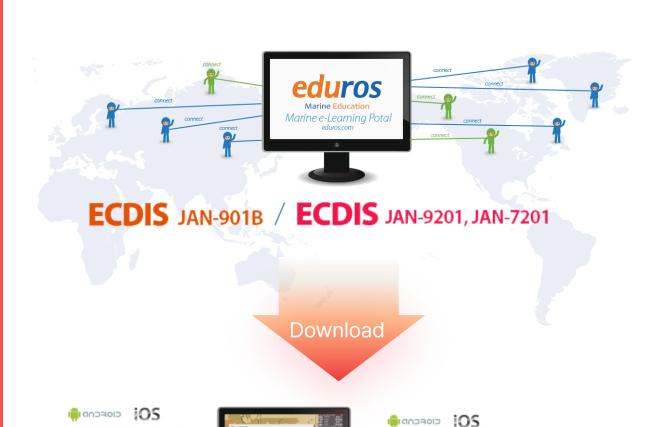




www.eduros.com

02 BUSINESS

eduros ECDIS



PC Device

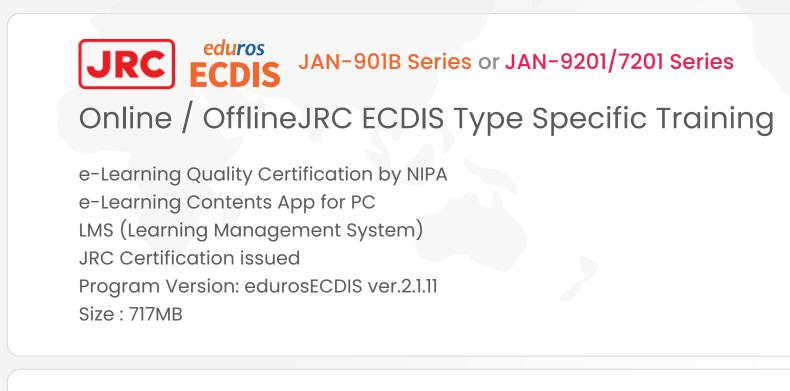
Smart Device

e-Learning USB

JRC ECDIS Type Specific Training

Key Features

'edurosECDIS' is an online and offline e-learning program by JRC(Japan Radio Company) designed to enhance user familiarity with electronic navigation ECDIS. By combining CBT (Computer-Based Training) and WBT (Web-Based Training) with web-based LCMS (Learning and Contents Management System) equipment training on eduros.com, users have the opportunity to acquire an accredited JRC Maker certificate.



COURSE-TYPE A

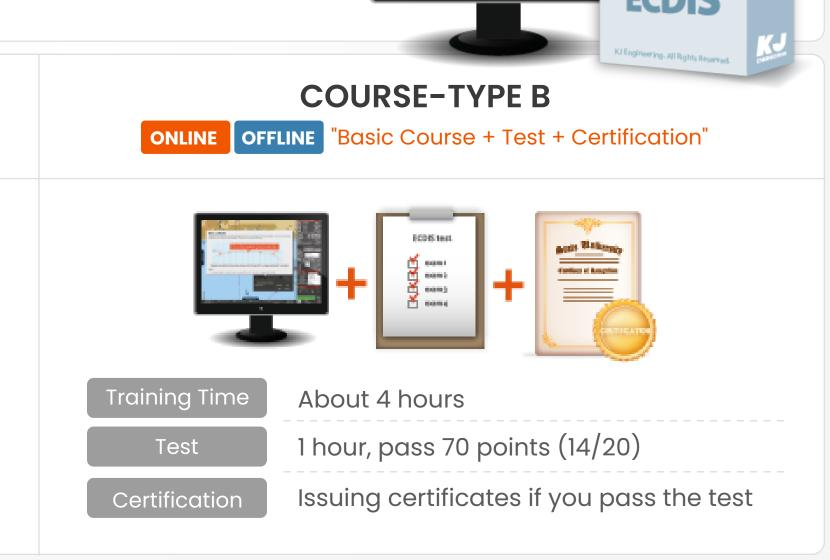
ONLINE OFFLINE "Basic Course"

About 4 hours

Training Time

Test

Certification



Digital Book

02 BUSINESS

Map based Mariners SNS

Service Overview

'SeaSo' is a Map-based marine SNS and a communication messenger for marine people to promote relaxation and well-being by smoothly connecting communication with the sea. Through the SeaSo app, sailors and friends can post, photos, shorts etc. to the feed, check location(map) and find friends, and freely share marine life (lifelogging)* anytime, anywhere in chat and communities.

* Lifelogging : An activity of recording, storing, and sharing various experiences and information about one's life.

SeaSo

Sea Social Networking Service



Creative Ocean

Formation of a 'new marine play culture' in which the MZ generation

Ocean Story, V-log

Communicate Ocean

The first maritime service that creates shared value

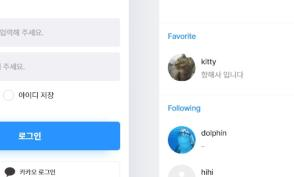
Make friends, Chat

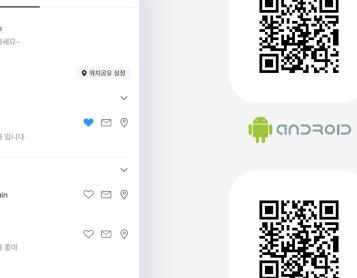
Experience Ocean

Above the sea, in our own special space Community space to

enjoy relaxation

로그인 아이디(이메일)를 입력해 주세요. 비밀번호를 입력해 주세요.











 ☆
 □
 ➡
 ☆

 홍
 피트
 계시판
 채팅
 마이페이지







Global Nav./Com. Equipment Sales

Key Features

We provide navigation and communication equipment and services from JRC (Japan Radio Co., Ltd / 日本無線).

Furthermore, we offer equipment and parts tailored for new ships and operating vessels, with more efficient prices and services available.

JRC Sales Agency







Installation





SR/SE Inspection

NAVIGATION EQUIPMENT



JMR-9200/7200 Series



High-performance, User-friendly radar for vessels 500+ GT (*optional: Safety Zone Viewer Update)



JCY-1900

VDR (Voyage Data Recorder)

Long term performance and trusted operation



JSS-2150/2250/2500

MF/HF RADIO

Guaranteed enhanced performance and stability



SMART SHIP INITIATIVES



NCR-333

Navtex Receiver

5.7 inch Wide LCD Screen & Automatic Tune Function by GPS

SATELLITE COMMUNICATIONS EQUIPMENT



JUE-100GX

Inmarsat Global Xpress

Ensured coverage with expandable dual antenna interswitch



JUE-95LT

Inmarsat Mini-C LRIT Mobile offshore drilling units SSV

Smart Ship Viewer Ship Monitoring Service

JAN-470

J-Marine NeCST

Large touch display with cloud functionality

Sales



Ship Equipment All-in-One Service

Key Features

We provide all-in-one services, encompassing the repair and technical support of JRC navigation and communication systems, including classification inspections by entities such as KR, NK, LR, CCS, BV, and others.

Optimal Quality Assurance

Stringent Safety Procedure and Management

Industry-Leading Engineers & Expert Coordinators

Customer Satisfaction Service

Sales









SR/SE Inspection




ClassNK

Tech. Service







Navigation Equipment

Radar / VDR / ECDIS / Speed Log / Echo Sounder / GPS

Safety Radio Service

GMDSS / AIS / SSAS & LRIT / EPIRB

Satellite Communication

VSAT / Citadel Solutions / Iridium / Fleet Broadband

CCTV System

UHF Onboard Comm. System

Tech. Service











Ship Equipment All-in-One Service

Key Features

We provide all-in-one services, encompassing the repair and technical support of JRC navigation and communication systems, including classification inspections by entities such as KR, NK, LR, CCS, BV, and others.

Optimal Quality Assurance

Stringent Safety Procedure and Management

Industry-Leading Engineers & Expert Coordinators

Customer Satisfaction Service

A Sales



3 Installation



Inspection /Repair



D SR/SE Inspection





- RADAR / ECDIS / VDR(Voyage Data Recorder)
- Communication Equipment (GMDSS)
- GYRO COMPASS, MAGNETIC COMPASS
- GPS, ANEMOMETER
- Communication System(Auto-Tel, CBT, PA, CAS, Etc.)
- CCTV
- Classification Survey
- Korea Communications Commission radio station permission
- Korea Communications Agency radio station inspection
- VDR Annual Performance Test (COC issue)
- Newly introduced ship's T.O.C. task

Satellite Solutions



Marine Broadband Services

Key Features

We provide comprehensive maritime satellite communication solutions, encompassing both Inmarsat and Iridium satellite telecommunication services.

Inmarsat

Global Maritime Communication Revolution

Iridium

Compact Maritime Connectivity

Anti-Piracy

Robust Anti-Piracy Security

Maritime Telecommunication


Seamless Global Voice and Data Connectivity

Process

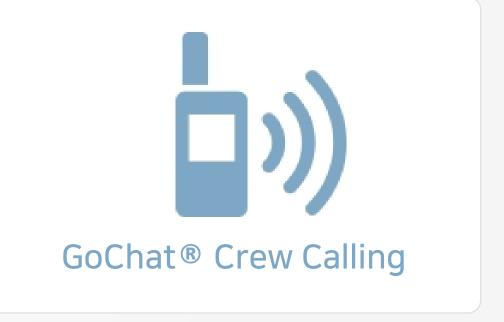
Terminal and Sim Card purchase



Activity(takes 1-2 days)



Monthly basic fee +a



O Partner


















GOVERNMENT







YARD





SHIP MANAGEMENT COMPANY







PARTNER









ThankYou

For Your Business

- Email Address sales@kjeng.kr / service@kjeng.kr
- **Contact Numbers** +82-(0)51-404-5650
- * Address #605, EunsanBay Bldg., 88, Jungang-daero, Jung-gu, Busan 48939, Korea / www.kjeng.kr